


Agenda

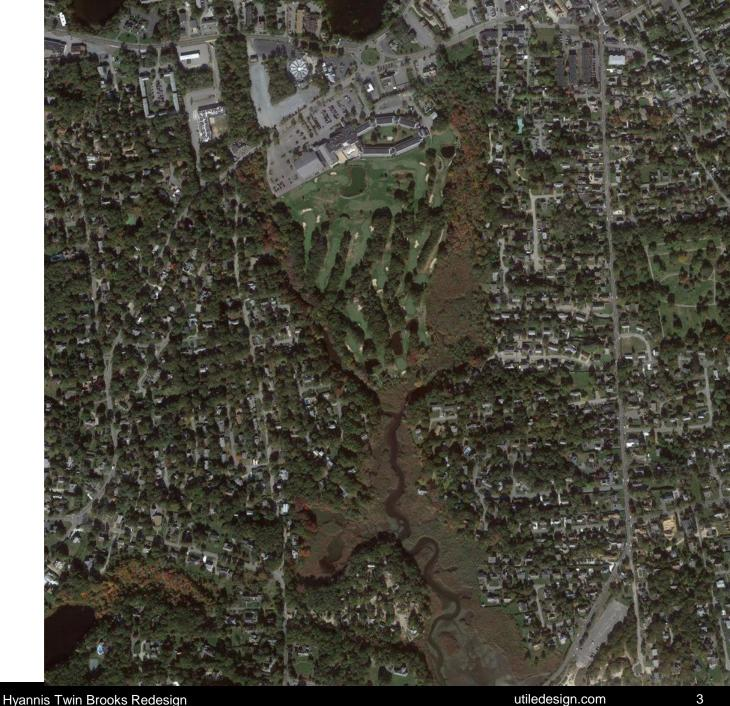
1. Introduction

- a. Context and Background
- b. Why this study?
- 2. Public Engagement Summary
- 3. Town Planning and Ecological Contexts
- 4. Open Space Concepts
- **5. Alternative Development Proposals**
- 6. Implementation and Feasibility



Context and Background

- Largest proposed development in Hyannis/Barnstable
- On one of largest remaining parcels of open space in a community that is underserved for open space; just as there is a need for affordable housing, there is also a need for affordable recreation
- While BLT is a conservation organization, we recognize the importance of housing to our community; we are looking for a direction to support, to be constructive in our engagement
- 3-pronged approach



Current Development Proposal

Emblem Hyannis

- 312-unit apartment complex. Studio, 1, 2, and 3bedroom apartments in 13 three-story buildings around surface parking lots
- Monthly rents will range from the mid-\$1,000s to the upper-\$2,000s (U.S. Census ACS: Barnstable 2015-2019 median gross rent \$1,311)
- 10% Affordable Housing Units (31 apartments)
- Requires Cape Cod Commission and Town of Barnstable approval through Developer's Agreement



Hyannis Twin Brooks Project

Other Planned Developments in Hyannis

Many housing units are already being developed in Hyannis

Recent and planned housing developments in Hyannis: 854 units

The town has explored better places in Hyannis for housing such as:

- underutilized parcels and parking areas in the GIZ
- areas close to highway exits with less traffic impact

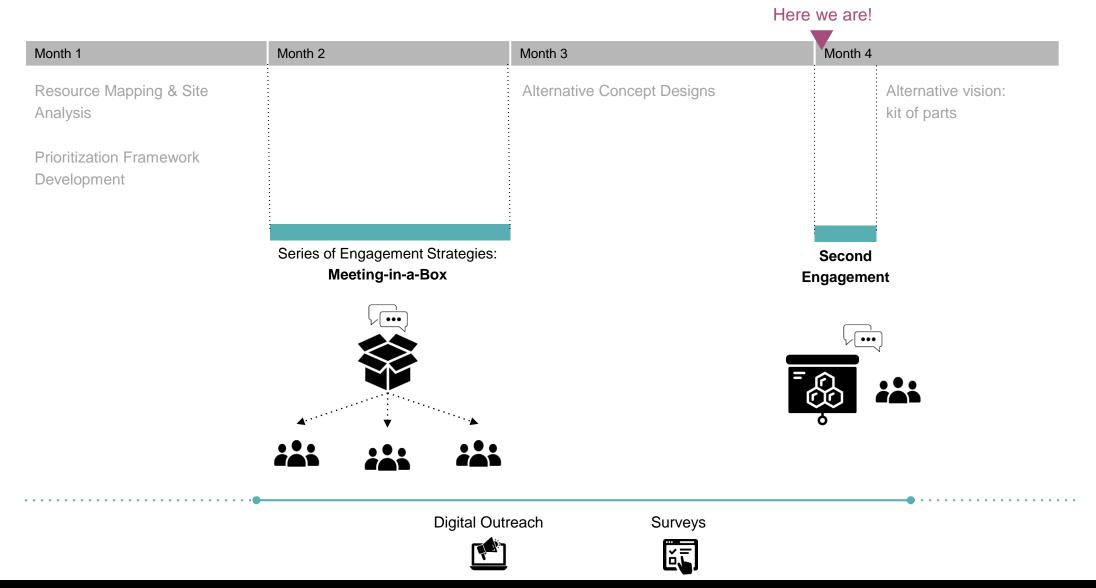


Why this effort?

- Provide options to help the Town be proactive around community design, rather than reactive
- Explore alternatives that balance the need for housing, affordable housing, conservation and open space
- Evaluate the current proposal in the larger context of Hyannis and Barnstable, and broaden our evaluation criteria beyond the project boundaries
- This is a precedent-setting development
- Change is possible. Build community consensus

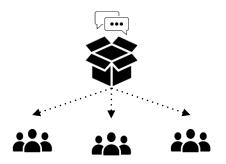


Where we are in the Process



Public engagement to date

Community-wide perspectives



Meetings

- Cape Cod Synagogue 10
- No Place for Hate 6 (NAACP, CORD, Brazilian, AmplifyPOC)
- HYCC public meeting 24
- Brazilian Community 20
- Save Twin Brooks HyannisPort 100
- Save Twin Brooks DoubleTree 200
- Town Land Acquisition and Preservation Committee X 2



Surveys (151 participants) + 230 views of recorded presentation





Meetings with decision -makers

- Mark Ells, Town Manager
- Elizabeth Jenkins, Director of Planning
- Kip Diggs, State Rep

Hyannis Twin Brooks Redesign

 Town Councilors: Kris Clark, Paula Schnepp, Gordon Starr, Paul Hebert, Deb Dagwan/Jeffrey Mendes





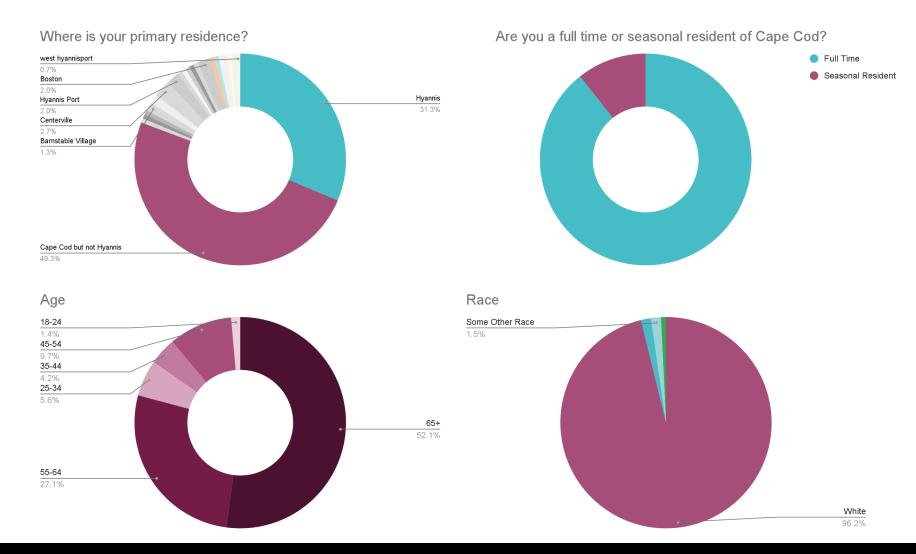
Press: multiple articles, columns, and broadcast news coverage in the following media outlets: Cape Cod Times, WCAI, Barnstable Patriot, Cape & Plymouth **Business**



Barnstable High School AP Science is doing a project on the Twin Brooks development project

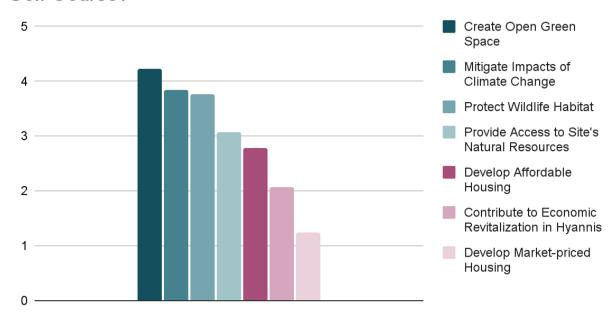
Who participated in the survey?

151 participants



Prioritize environmental conservation over development

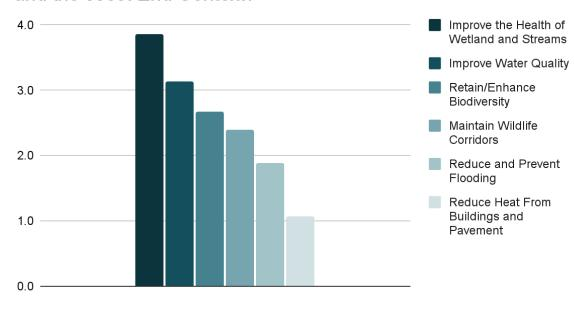
What are your overall priorities for the reuse of the Twin Brooks Golf Course?





Focus on improving wetland health and improving water quality

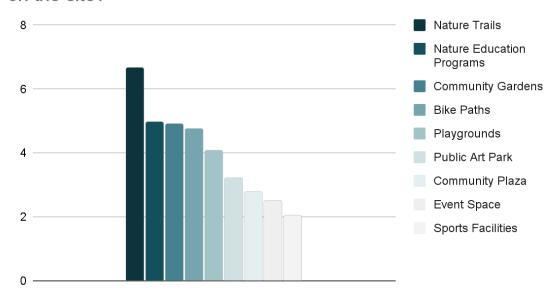
Which environmental strategies are most important for the site and the West End Context?





Open space to explore and learn more about nature

What type of activities do you envision for the new open space on the site?



Other ideas: agriculture, picnic areas, observational decks, historical markers, interpretive signage, wildlife lookout, music venue, wheelchair accessible paths, golf, food forest, memorial garden, indoor pools, art classes, pickleball courts, flower fields, youth center, permaculture demonstration garden, chip and putt, glamping, birdwalks.







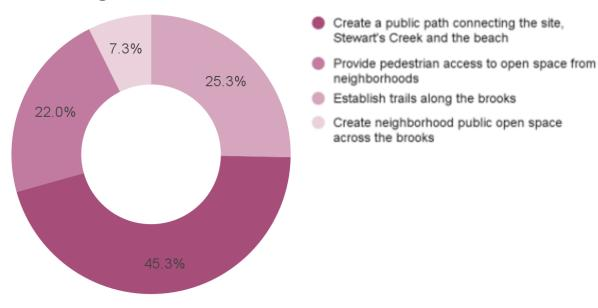


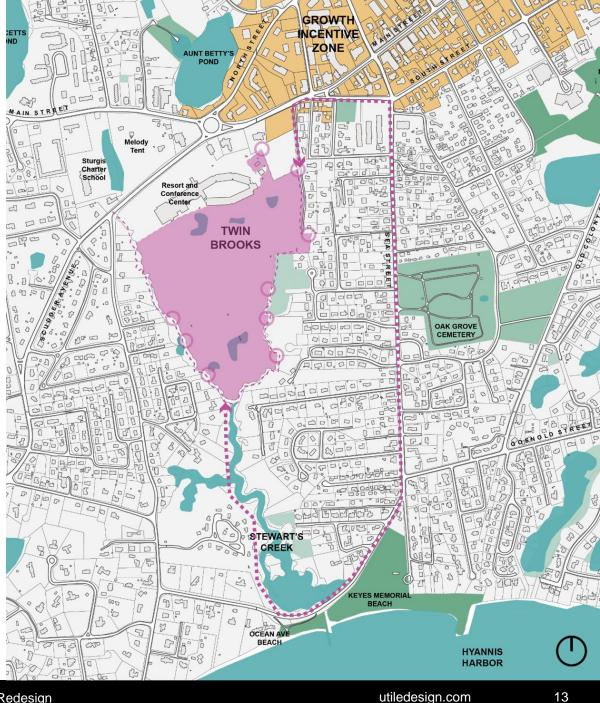




Create a loop connecting the site with Stewart's Creek and the beach

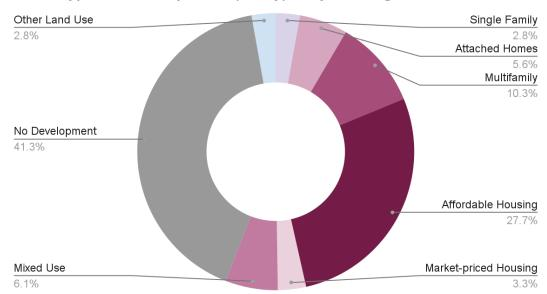
How would you connect the site and the Greenwood and Sea Street neighborhoods?





If any development happens, it should be medium density affordable housing

What type of development (if any) do you imagine on the site?



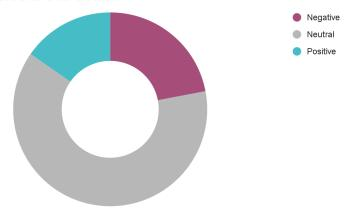
Hyannis Twin Brooks Redesign



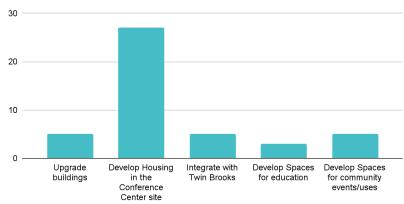


Conference Center could be redeveloped as housing

What is your perception of the Conference Center adjacent to the Twin Brooks Golf Course?



What are some ideas for the Conference Center site's role in this project?





Other opportunities and challenges

ACCESSIBILITY

MAINTAIN GOLF COURSE

ENERGY GENERATION

OPEN SPACE

NATURE EDUCATION

RESILIENCE

COMMUNITY GARDEN

TOURISM

TRAFFIC

NATURE TRAIL

WATER QUALITY

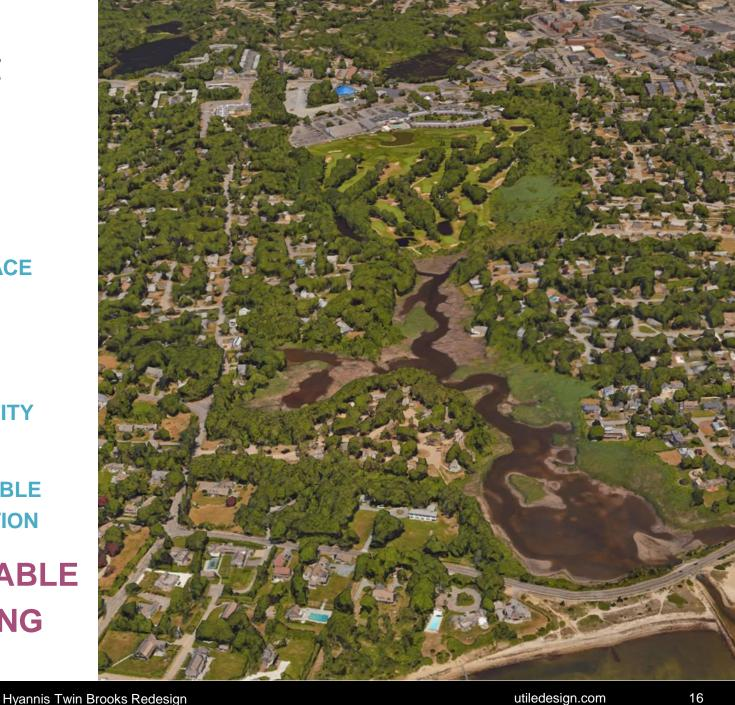
PROTECT BEAUTY

HORTICULTURE

PRESERVE NATURE

AFFORDABLE RECREATION

WATER INFRASTRUCTURE **AFFORDABLE** HOUSING



Planning Context

Community input aligns with priorities identified in recent planning efforts

Growth Incentive Zone

"The Town envisions continued infill of mixed-use and residential development in downtown Hyannis and is planning for the potential redevelopment of retail plazas along the Route 132 corridor." - Downtown Hyannis GIZ Application

Downtown Zoning

2018, pg.77

"Address housing goals including increasing housing density, equity, and diversity; Encourage housing production and mixed use development at humanscale density, and create predictable outcomes in urban form" -Hyannis **Zoning Update**

Housing Needs Assessment

"An estimated 57% of Hyannis households are housing cost burdened."

- Barnstable Housing Production Plan 2016, pg 33

Housing Production Plan

"Strengthen partnerships with organizations addressing affordable housing needs...Ensure that new development promotes smart growth and protection of natural resources."

Open Space and Recreation Plan

"Protect and maintain a maximum amount of open space to enhance environmental protection, recreational opportunities and community character."

"One of the ways communities can address environmental injustices is through open space and recreational resource planning." -OSRP

"Sufficient park and recreation space is needed to support additional growth and accommodate residents, employees, and visitors." -OSRP

"Continue the Town's strong commitment to acquiring open space, consistent with the criteria used to guide land protection decisions." -OSRP

Hyannis Twin Brooks Project

Ecological Context

The site is part of a larger ecological and tidal system, including Joshua's Brook and Stewart's Creek, with subsurface water connections from Aunt Betty's and Fawcett's Ponds to Lewis Bay.

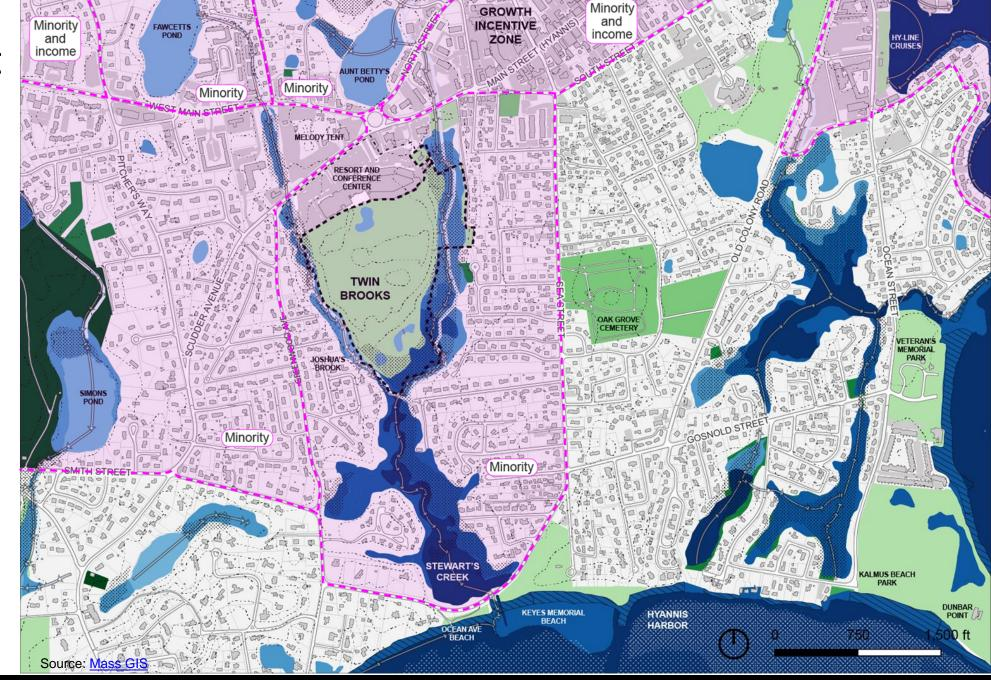
Contour lines (10 ft) Subsurface water connections Wetlands Estuarine and Marine Deepwater Estuarine and Marine Wetland Freshwater Emergent Wetland Freshwater Forested/Shrub Wetland Freshwater Pond Open Space Recreation Conservation



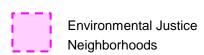
Social Context

Adjacent to the one major Environmental Justice community on Cape Cod.

Low-income and minority communities are most vulnerable to environmental justice issues.

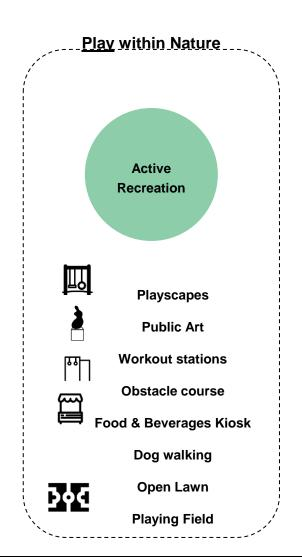


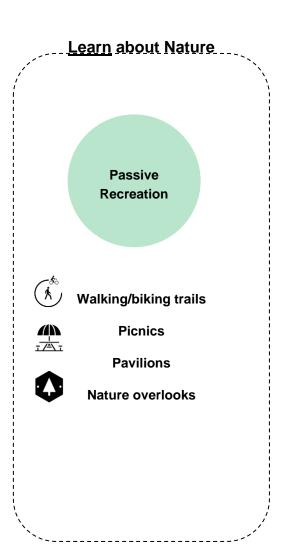
Hyannis Twin Brooks Redesign

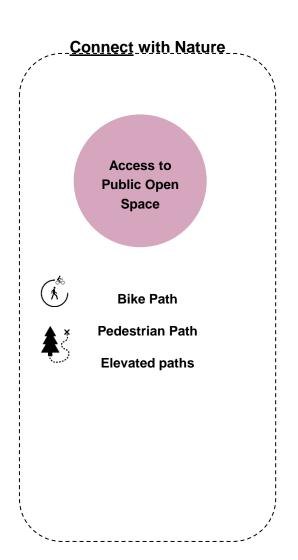


Open Space Concepts

A wide range of both active and passive open spaces are possible










Open Space Framework

Open space as destination with wide range of activities







Hyannis Twin Brooks Redesign



Alternative Plan Proposals Summary: Common elements

- Increased housing affordability in a greater variety of building types
- Consider whole or partial redevelopment of the Convention Center site, to move density closer to GIZ and public realm, preserve more of the open space
- Identify opportunities for pedestrian and bicycle connectivity to and through the site and adjacent neighborhoods
- Additional areas for conserved/restored open space as well as usable open space
- Higher levels of sustainability reduced storm water runoff, etc.
- Reduced total units for less traffic impact.

The alternatives represent a series of options intended to expand the discussion of what may be possible here.



Dennis Commons. Dennisport, MA

Concept Design Alternatives

Site Plan Framework

Possibilities	1	2	3
Developed	13	19	16
Area	acres	acres	acres
Open Space	40	34	37
Area	acres	acres	acres

Access to Open Space

Bike & Pedestrian Paths

Conservation

Oak / Pine Barren Woodland

Ponds and Streams Riparian Edge



Housing Density Possibilities

1 - Mid Density	2 - Mid-Low Density	3 - Low Density
100% of Golf Course site preserved as Open Space	85% of Golf Course site preserved as Open Space	92% of Golf Course site preserved as Open Space
250 units (20 units/acre)	150-200 units (11 units/acre)	150 units (9 units/acre)
Multifamily Buildings Redevelop: all of Conference Center site	Multifamily Buildings + Townhouses Redevelop: part of Conference Center site and extend into Golf Course site	Townhouses Redevelop: all of Conference Center site and extend into Golf Course site
Goal: Minimum 25% affordable units	<u>Goal:</u> Minimum 20% affordable units	<u>Goal:</u> Minimum 20% affordable units

2A: Maintain existing conference building

2B: Maintain existing conference bldg and redevelop hotel.

2C: Develop new retail

24

Mid Density 20 units/acre





18 West Rd, Orleans

720 Pitchers Way, Hyannis (Barnstable Housing Authority project)

Hyannis Twin Brooks Redesign

Housing Density Possibility: 1

Mid Density

Units	250
Stories	3
Parking ratio	1.5 / du

Plant Communities

C

Oak/ Pine Barrens Woodland



Native Sand Plain Little Bluestem Meadow



Low Mow Lawn



Pond Riparian Edge



Ponds- Open Water/ Wetlands



Stream Riparian Corridor

Access to Open Space

Bike Path

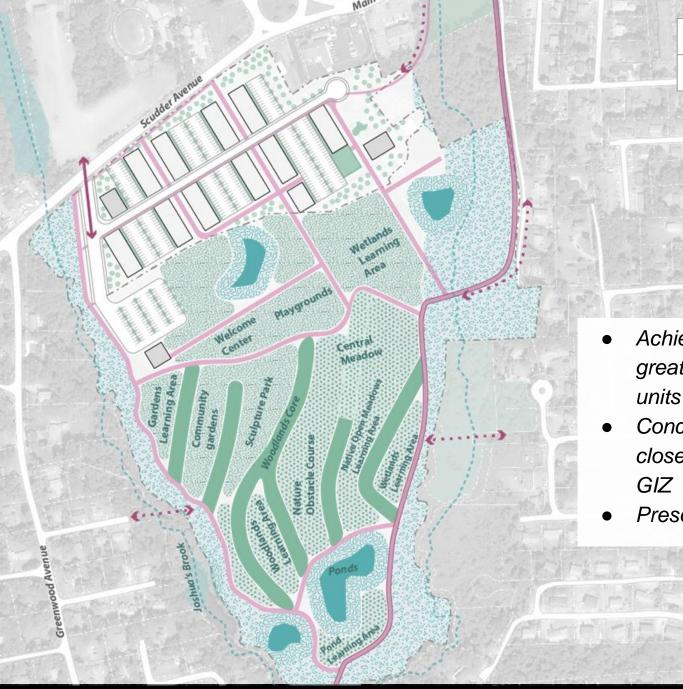
Pedestrian Path

→ Pu

Public vehicular access

••••

public pedestrian access



Hyannis Twin Brooks Redesign

Achieve a high density with greatest potential for affordable

Developed Area

Open Space Area

13 acres

40 acres

Concentrate development closer to Downtown and the GIZ

Preserve the most open space

Mid-Low Density

11 units/acre





Dennis Commons. Dennisport, MA

Bayberry Village. Orleans, MA. Cape Cod.

Hyannis Twin Brooks Redesign

27

Housing Density Possibility: 2A

Mid-low Density

+ existing conference building

	Units	200
White is	Stories	2-3
1000	Parking ratio	1.75 / du

Plant Communities



Oak/ Pine Barrens Woodland



Native Sand Plain Little Bluestem Meadow



Low Mow Lawn



Pond Riparian Edge



Ponds- Open Water/ Wetlands



Stream Riparian Corridor

Access to Open Space

Bike Path

Pedestrian Path

Public vehicular access

public pedestrian access



19 acres

34 acres



Housing Density Possibility: 2C

Mid-low Density + retail

Units (20% affordable)	200
Stories	2-3
Parking ratio resi	1.75 / du
Parking ratio retail	5 per 1,000sf

Plant Communities



Oak/ Pine Barrens Woodland



Native Sand Plain Little Bluestem Meadow



Low Mow Lawn



Pond Riparian Edge



Ponds- Open Water/ Wetlands



Stream Riparian Corridor

Access to Open Space

Bike Path

Pedestrian Path

Public vehicular access

public pedestrian access



Low Density

9 units/acre





Heritage Sands. Dennisport, MA. Cape Cod

Village at Old Main, Falmouth MA. Cape Cod.

Hyannis Twin Brooks Redesign

Housing Density Possibility: 3

Low Density

Units	150
Stories	2-3
Parking ratio	2 / du

Plant Communities

Oak/ Pine Barrens Woodland



Native Sand Plain Little Bluestem Meadow



Low Mow Lawn



Pond Riparian Edge



Ponds- Open Water/ Wetlands



Stream Riparian Corridor

Access to Open Space

Bike Path

Pedestrian Path

Public vehicular access

public pedestrian access



16 acres

37 acres



Landscape Elements and Sustainable Building Practices

Strategies that ensure a sustainable redevelopment



Implementation and Feasibility

More creative approaches may require other funding sources. There are precedents for success:



Affordable housing funds (LIHTC, MassHousing workforce relevant mixed use precedent) and partnerships with Community **Development Corporations**



- State funds for Green infrastructure
- State and federal funds for open space, resiliency, EJ communities



- Public private partnerships
- Private philanthropic investment



- Town Community Preservation Act
- **Eminent domain**

Affordable Housing Funds

Low Income Housing Tax Credits for 100%, deeply affordable development



Seaside Provincetown, Cape Cod Town, Uses LIHTCs to Build Housing for Residents

LEAD DEVELOPER THE COMMUNITY BULIDERS

FAMILIES, RURAL

CONGRESSIONAL DISTRIC **MASSACHUSETTS 9TH**

RENTAL HOMES

FINANCING

- \$11.7 million in Neighborhood Stabilization Program 2 funds
- \$9.2 million in LIHTC equity from Red Stone Equity Partners
- \$1 million in Community Based Housing program and HOME funds from state of Massachusetts
- \$550,000 in Community Based Housing program and HOME funds from Massachusetts Affordable Housing Trust Fund
- \$125,000 in HOME funds from Barnstable County

utile Barnstable Land Trust Hyannis Twin Brooks Redesign

Affordable Housing Funds

MassHousing Workforce funds to increase affordability in market rate development





MassHousing is providing \$1.5 million to support the development of the <u>Village at Nauset Green</u>, Eastham, MA. Cape Cod.

State Funds for Green Infrastructure

Massachusetts Department of Environmental Protection funds aimed at protecting the environment



<u>The Town of Watertown</u> was awarded a grant from the Massachusetts Department of Environmental Protection.

State Funds for Infrastructure: MassWorks

Leveraging private development to provide infrastructural benefits to the broader Town





Hyannis Regional Commercial Center Traffic & Pedestrian Improvements -- \$3,753,000 MassWorks funds leveraged multiple private developments in the area.

State and federal funds for open space, resiliency, EJ communities

Funds for projects that address environmental justice issues



Groundwork Southcoast of Massachusetts funded a project that will address environmental justice issues in <u>New Bedford, MA.</u>



Eminent Domain

Effective negotiation tool for the acquisition of extremely important community asset





Cape Cod Sea Camps in Brewster

Private philanthropic investment

Conserving and managing a valuable community asset



Eagle Pond Sanctuary, Cotuit, MA



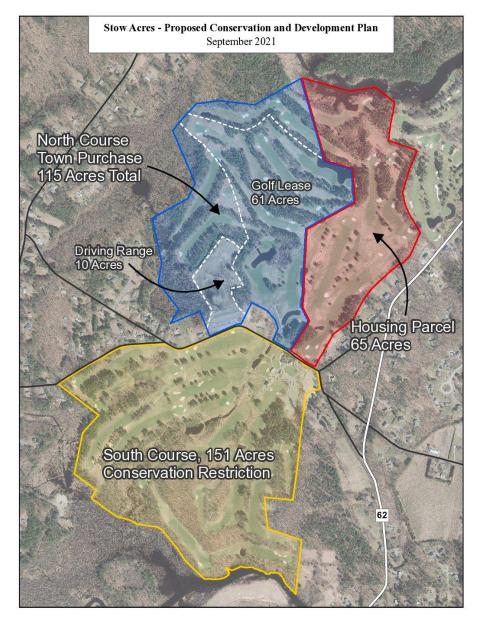


Public-Private Partnership

Partnering to advance interests of all parties



Single-family homes, a golf course and public conservation and recreation are all part of the vision for Stow Acres Country Club.



Conclusions

- The concepts reflect input from diverse groups of residents and align with priorities already identified in Town planning efforts.
- There are big opportunities to address community goals on these sites (open space, conservation, affordable housing). Many of these cannot be solved by market rate development alone.
- Developing more Hyannis-specific approaches on the site will take more time, but the Town has the regulatory authority here to seek development options more closely aligned with its own planning objectives.
- This development will be precedent-setting for both the Town and the Cape. What we let/make happen here may impact the future uses of other golf courses and large open spaces on Cape Cod.

