Historic Preservation Tools & Grants

Home > Work > Historic Preservation Tools & Grants

Cape towns utilize a wide variety of tools to protect their historic resources. The most commonly used are local historic districts and demolition delay bylaws, though many towns have also adopted more specialized regulations. Some historic resource protections are initiated by town historical commissions, while others are spurred by planning boards, nonprofit historic societies, and neighborhood groups. Key information about tools such as historic inventories and districts is available at the <u>Massachusetts Historical Commission</u>. The <u>Secretary of the Interior's Standards for Treatment of Historic Properties</u> also offer valuable guidance for work on historic buildings.

Historic Preservation Tools

Inventories

Inventory is an important first step toward protecting a community's historic resources. Historic inventories can be used to teach people about their community's history and to guide town boards in future land use decisions. The Massachusetts Historical Commission (MHC) provides standardized inventory forms for different types of historic resources. The forms are typically filled out by local historical commission members, volunteers, or private consultants, and many Cape towns have sought grants to support this work. Completed forms are kept both in the town and at MHC, which provides online access through its MACRIS database. MHC's <u>MACRIS maps</u> provides a map-based view of all historic properties in the MACRIS database, allowing you to zoom in on a specific town or neighborhood and click on an inventory point to access its historic inventory form. Some Cape towns have an inventory of heritage landscapes, completed in conjunction with students from Boston University's Preservation Studies Graduate Program and following Massachusetts Department of Conservation and Recreation guidelines. These reports can be viewed from our Projects and Publications page.

Local Historic Districts

Local Historic Districts provide the greatest protection for historic resources. They require review by a historic district commission for any exterior alteration to buildings and structures visible from a public way. On Cape Cod, local historic districts in the towns of Barnstable, Dennis, Eastham, Falmouth, Harwich, Mashpee, and Provincetown operate under Chapter 40C (the Historic Districts Act) of Massachusetts General Law. The town of Chatham established Historic Business districts under special legislation. The Old Kings Highway Regional Historic District, covering portions of Sandwich, Barnstable, Yarmouth, Dennis, Brewster and Orleans, was also created by a special act of legislation.

National Register Buildings & Districts

National Register of Historic Places offers special protection for individual historic buildings and larger historic areas on Cape Cod. Under the Cape Cod Commission Act, demolition or substantial alteration of National Register properties, whether individually listed or a contributing part of a National Register Historic District, are subject to review by the Cape Cod Commission if there is no other historic district protection in place. (See <u>Referring Historic Properties to the Cape Cod</u> <u>Commission for Review</u>.)

Thousands of historic properties on Cape Cod are listed on the National Register of Historic Places. The towns of Barnstable, Brewster, Chatham, Eastham, Falmouth, Harwich, Provincetown, Sandwich, Wellfleet, and Yarmouth all have https://www.capecodcommission.org/our-work/historic-preservation-tools/ National Register Historic Districts. Individual National Register properties are also located in Bourne, Dennis, Mashpee,

Orleans, and Truro.

Preservation Bylaws

Demolition Delay Bylaws create time to explore alternatives to demolition of historically significant buildings. Any demolition permit request is reviewed by the town's Historical Commission to determine if a building is "preferably preserved" and if a delay period should be imposed. On Cape Cod, delay periods range from 6 to 18 months. See the Cape Cod Commission's <u>Demolition Delay Network</u>.

Zoning Regulations can be crafted to support or provide incentives for historic preservation. Special zoning overlay districts such as Harwich's Village Commercial Overlay District allows smaller setbacks and mixed uses consistent with historic development patterns. Orleans' Village Center District and Architectural Review regulations establish design criteria that encourage protection of historic buildings and settings. Other towns allow flexible dimensional standards when historic buildings are preserved, or include special permit criteria to protect historic structures. The Cape Cod Commission's <u>Village Development Model Bylaw</u> guides small-scale, mixed-use development in village centers. It can be established as an overlay district or as a stand-alone zoning district.

Archaeological Resource Districts aim to protect archaeological sites by limiting ground disturbance in sensitive areas. The towns of Barnstable and Brewster protect historic values in their Wetland Protection Bylaws, using Massachusetts Historical Commission review to help determine if an area is likely to have archaeological significance.

Scenic Road Bylaws protect trees, stone walls, and features that fall within the right-of-way of designated roads. A planning board hearing is required prior to repair, maintenance, reconstruction, or paving work if it would involve removal or cutting of trees, or destruction of stone walls within the road right-of-way. It does not address trees or walls on adjacent private property. Barnstable, Falmouth, and Sandwich coordinate their scenic road reviews with the Planning Board, Department of Public Works, Tree Warden, and Historical Commission.

Districts of Critical Planning Concern are a tool created by the Cape Cod Commission Act to protect special resource areas. Towns nominate an area to the Cape Cod Commission and work with Commission staff to craft regulations that protect the district. The <u>Designated DCPCs</u> page describes the Centerville Village, Craigville Beach, and Sandwich Three Ponds DCPC regulations to protect cultural and scenic resources.

Preservation Restrictions

Preservation Restrictions and Conservation Restrictions are legal agreements used to protect historic buildings and lands from change. The restrictions are drawn up by the property owner and a nonprofit preservation group or a government entity who is responsible for their enforcement. Restrictions can be placed on buildings or on land, and may also be used to protect archaeological resources hidden beneath the surface of the land.

The Massachusetts Historical Commission holds Preservation Restrictions on numerous Cape properties that have received preservation grant monies. Preservation Restrictions are required for some projects that use Community Preservation Act (CPA) funding, and many of these restrictions are held by conservation trusts and local historical commissions.

See also the Placing Preservation Restrictions on Historic Resources fact sheet.

Grant Programs that Support Historic Preservation Projects

State Grant Programs

Massachusetts Preservation Projects Fund (MPPF) is a matching-grant program that supports preservation of historic properties owned by municipalities and nonprofit organizations. It is administered by the Massachusetts Historical Commission. MPPF has funded historic renovation or "bricks and mortar" projects in many Cape towns including Provincetown, Yarmouth, Falmouth, and Sandwich. Grants are also available for pre-development projects and acquisition projects. (See the Massachusetts Historical Commission site; 617-727-8470.)

Massachusetts Historical Commission's Survey and Planning Grant is a program available to towns to fund inventories of historic properties and preservation planning efforts. (See the <u>Massachusetts Historical Commission site</u>; 617-727-8470.)

Massachusetts Documentary Heritage Grant Program focuses on the preservation of historic records. It is administered by the Massachusetts Historical Records Advisory Board; contact the State Archivist. (See the <u>Massachusetts</u> <u>Historical Records Advisory Board site</u>; 617-727-2816 ext. 257.)

Massachusetts Foundation for the Humanities offers exhibition grants and media grants that can be used to educate people about historic preservation efforts and significant properties. (See the <u>Mass Humanities site</u>; 413-584-8440 or 617-923-1678.)

Massachusetts Cultural Council offers preservation-related grants through its folk arts and heritage program, and traditional arts apprenticeships program. (See the <u>Massachusetts Cultural Council site</u>; 617-727-3668.)

Massachusetts Historic Rehabilitation Tax Credit provides a tax credit equal to 20 percent of "qualified rehabilitation expenditures" on historic structures listed or eligible for listing on the National Register of Historic Places. This state legislation has been used to support rehabilitation and reuse of historic school buildings in Yarmouth and Bourne. The Massachusetts Historical Commission administers the tax credit. (See the <u>Massachusetts Historical Commission site</u>; 617-727-8470.)

Federal Grant Programs

The National Trust for Historic Preservation offers grants through the Johanna Favrot Fund, the Preservation Services Fund, and others. Eligible grant activities range from consultant services, to design and production of communications materials, to preservation conferences, workshops, and preservation education programs. (See the <u>National Trust for</u> <u>Historic Preservation site</u>; 202-588-6000.)

The National Endowment for the Humanities offers implementation grants for museums and historical organizations; planning grants for museums, libraries and special projects; preservation assistance grants; and grants for stabilizing humanities collections. (See the <u>National Endowment for the Humanities site</u>; 800-NEH-1121 or 202-606-8400.

The Advisory Council for Historic Preservation maintains a site that provides information on historic preservation grant programs. (See the <u>Advisory Council on Historic Preservation</u> site; 202-606-8503.)

Local & Regional Grant Programs

Massachusetts Community Preservation Act (CPA), a state act passed in September 2000, allows towns to adopt up to a 3-percent surcharge on local property taxes to fund historic preservation, open space protection, and affordable housing. A local committee is established to review requests for funding and recommend how funds should be allocated. Decisions are made by town meeting or town council vote. The Community Preservation Coalition maintains a listing of all CPA grants awarded for historic preservation projects across the state (see <u>Mass.gov</u> site).

<u>The Cape Cod Foundation</u> (800-947-2322, 508-790-3040) manages more that 120 individual charitable funds, many of which are set up by donors to address specific issues, including historic preservation and related programs.

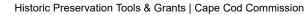
Contact

Sarah Korjeff skorjeff@capecodcommission.org





INITIATIVES Historic Preservation Projects & **Publications**





INITIATIVES Historic Preservation Workshops



INITIATIVES Demolition Delay Network



INITIATIVES Demolition Delays

an a	- Alle
	1 to
accession and the second	~ ~
	a com aligned
	- Star Will
WHAT LOAD AND A BURK STOR	1. 1. 18 24G

Learn More	
Our Work	

Resource Library

About Us

Calendar

Meeting Notices

Contact Us

Receive Our Newsletter

* Email

Contact Us

(T) 508-362-3828 frontdesk@capecodcommission.org





P.O. Box 3225 Main 226 St.

Barnstable, MA Title VI and Nondiscrimination ADA 02630 <u>Statement</u> <u>Policies</u> **Statement**

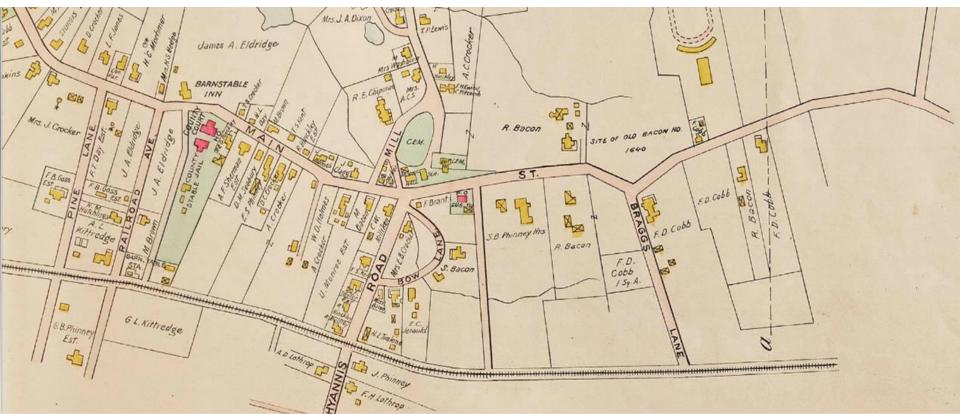
Website Design & Development by Bluehouse Group

Select Language POWERED BY Google TRANSLATE \mathbf{v}

<u>Site</u>



Historic Property Documentation Town of Barnstable






Types of Documentation

- National Historic Landmark
- National Register of Historic Places
 - Individually Listed Properties
 - Districts
- Massachusetts Historical Commission Inventory (Form Bs)



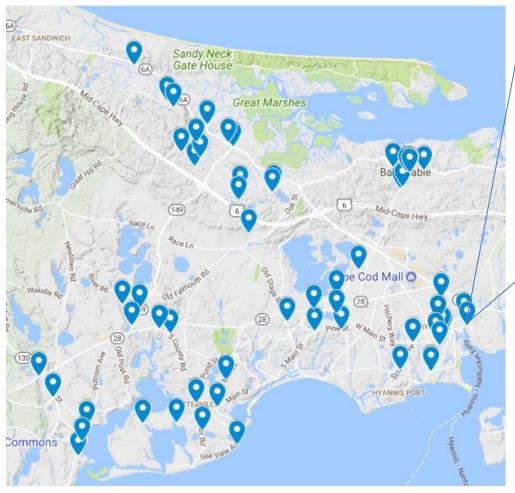


Kennedy Compound Listed as National Historic Landmark – 1972



National Historic Landmark







Edward Francis Gleason House, 1790 Listed on National Register, 1987

National Register of Historic Places – Individually Listed Properties





Craigville Historic District

Listed on National Register in 1987

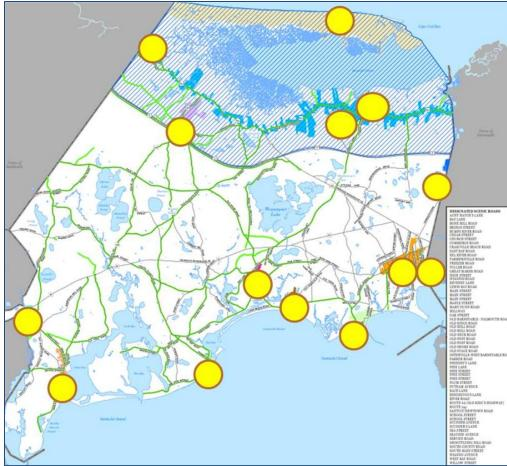
National Register of Historic Places – Districts

TOUR OF BARNSTINE

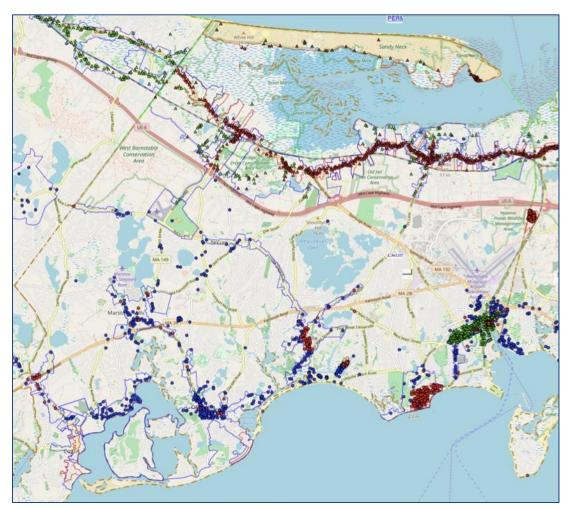
14 National Register Districts

- West Barnstable Village Historic District
- Hyannis Road Historic District
- Mill Way Historic District
- Sandy Neck Cultural Resources District
- Old Kings Highway Historic District (Rt. 6A)
- Pleasant School Street Historic District
- Municipal Group Historic District
- Hyannis Port Historic District
- Craigville Historic District
- Centerville Historic District (Main Street)
- Wianno Historic District
- Santuit Historic District
- Cotuit Historic District (Main Street)
- Yarmouth Campground

500+ contributing properties








1000+ inventoried properties in Barnstable





Isaac Crocker House (c. 1750)

Elements of Inventory Form



William D. Wolf House (c. 1873)

DEVELOPMENT OF PARTMENT

OWN OF BARNSTABLE



FORM B - BUILDING

MASSACHUSETTS HISTORICAL COMMISSION MASSACHUSETTS ARCHIVES BUILDING 220 MORRISSEY BOULEVARD BOSTON, MASSACHUSETTS 02125

Photograph



Topographic or Assessor's Map



Recorded by: Geoffrey E Melhuish, til-architects Organization: Town of Barnstable Date (month / year): August 2009

Assessor's Nanber	USGS Quad	Arca(s)	Form Number
226070			2353

Town: Barnstable

Place: (neighborhood or village) Centerville

Address: 17 Valley Avenue

Historie Name: William J. Clark and William D. Wolf House Uses: Present: Single-Family Residential

Original: Single-Family Residential

Date of Construction: c 1873

Source: Historic Maps and Deeds

Style/Form: No Style

Architect/Builder: Unknown

Exterior Material:

Foundation: Concrete

Wall/Trim: Wood Shingles Roof: Asphalt Shingles

Outbuildings/Secondary Structures:

Major Alterations (with dates): Replacement Windows - Late Twentieth century

Condition: Fair

Moved: no | x | yes | | Date _____

Acreage: .04 acre

Setting: The building faces north and is set back approximately ten feet from the east side of the Pleasant Avenue footpath.

> RECEIVED MAY 05 2011 MASS. HIST. COMM.

Identifying Information

Site Information

Photo/Map



MASSACHUSETTS HISTORICAL COMMISSION 220 MORENNEY BOLLEVARD, BOSTON, MASSACHEDIETTS 02125

Area(s) Form No. 2353

X Recommended for listing in the National Register of Historic Places. If checked, you must attack a completed National Register Oritoria Statement form.

Use as much space as necessary to complete the following entries, allowing text to flow onto additional continuation sheets.

ARCHITECTURAL DESCRIPTION:

Describe architectoral features. Evaluate the characteristics of this building in terms of other buildings within the community.

<u>17. Valley: Avenue</u> (BRN-2353) is a one-and-one-half story wood-frame cortage. The building adopts an irregular plan on a concrete foundation. The three-by-two bay building faces north and is set back approximately ten feet from the east side of the Pleasant Avenue footpath. The building terminates in a side gable roof shearhed with wood shingles. An interior brick chimney pierces the ridge of the roof. A shed roof wall dormer is featured on the north roof plane. The dormer features five contemporary 1/1 double bung windows set within simple wood frames. The residence is clad with wood shingles. A one-story shed roof poet is featured on the north levation. A paired 2/2 double-hung wood tash is located to the east. A one-story partially enclosed parch is featured at the northeast corner of the contage. The parch terminates in a hipped roof sheathed with asphalt shingles. 17 Valley Avenue is a modest late-nineteenth century wood frame residence.

HISTORICAL NARRATIVE

Discuss the history of the building. Explain its associations with local (or state) history. Include uses of the building, and the role(s) the owners/occupants played within the community.

In 1871 The New England Convention of the Christian Church purchased and established a camp meeting known as Camp Christian on the 160 acre Perry Farm in Centerville. In 1872 the Christian Camp Meeting Association (CMMA) was established with the purpose: "to hold and encourage others to hold religious services." Camp Christian was renamed Craigville in 1881 in honor of the life and ministry of Dr. J. Austin Craig, a prominent leader of the Christian Church (Christian Camp Meeting Association Brochure).

Situated on a bluff overlooking Nantucket Sound, with the Centerville River to the west and Lake Elizabeth and Red Lilly Pond on the east, it served as a spectacular spot for a retreat from everyday life. Families were able to buy or lease the 288 small lots, with clergy getting theirs free. They initially erected tents or built small shelters, and as time and means allowed, small cottages were constructed.

Today, the area is densely developed, with many cottages occupied year round. Craigville attracts a variety of visitors, both religious and secular, to its Conference Center throughout the year, one being the Cape Cod Writers' Center Annual Workshop. The conference Center is owned by the Christina Camp Meeting Association and managed by the Massachusetts Conference of the United Church of Christ (Centervillehistoricalmuseum.org - Check this out to be sure.

<u>17 Valley Avenue</u> (BRN-2353) appears to have been constructed c 1873 by William J. Clark (B. 1850) a carpenter and William D. Wolf [Dewolf] after the two purchased locs #164 and #165 of Perry's Plan of Cottage Lots from John A. Perry in 1872. Both men are from New Bedford. Deed research indicates that in 1893, the homestead is purchased by Elihu Bunker from the children of the deceased William J. Clark and William Dewolf. In 1913, Susan F. Tobey, "the only heir at Law and Next of Kin" of Elihu Bunker sold the property to Bessie L. Tobey. By 1961, the property is under the ownership of Jacob II. Tremper and his wife Frances B. Tremper, Jacob acquired the property after the death of Bessie Tobey Roberts. The property is currently owned by Sandra Tremper.

Architectural Description

Historical Narrative



INVENTORY FORM B CONTINUATION SHEET

TINUATION SHEET BARNSTARLE 17 Valley Avenue

Analyj Form No. 2243

MASSACHUSETTS HISTORICAL COMMISSION 220 Monimum Biology, Borton, Massachusetts 02125

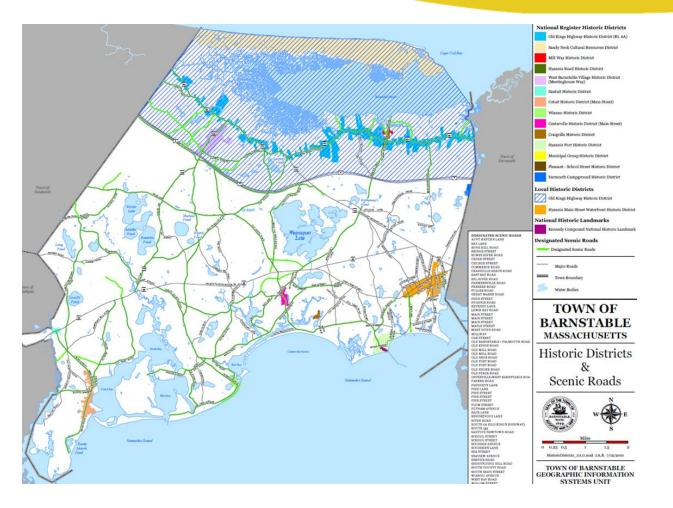
BIBLIOGRAPHY and/or REFERENCES

Bibliograph

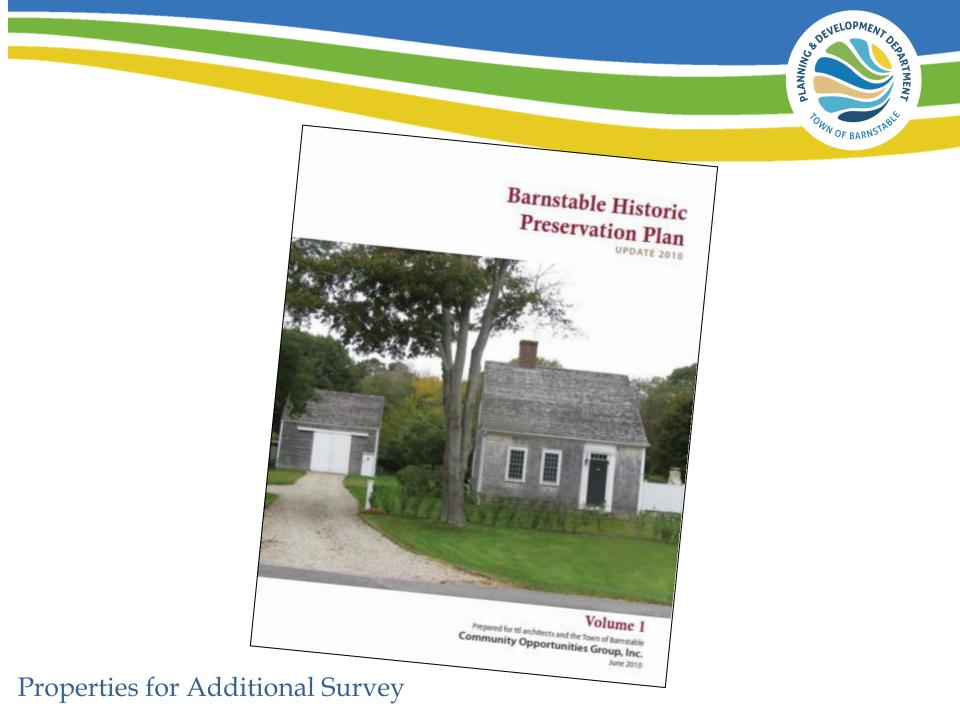
Barnatable County Registry of Deads. Pamily Scarch Grounds of the CCMA at Craigville, Barnatable Co., MA, 1895 Grounds of the CCMA at Craigville, Barnatable Co., MA, copy made 1928 Map of Barnatable - Craigville, Published by Walker Lithograph and Publishing Company, 1910. Perry's Plan of Cottage Lots, Christian Camp Ground, 1872 Perry's Plan of Cottage Lots, Christian Camp Ground, copy made 1937 Plan of Land in Barnatable, MA, 1924 Town of Barnatable, Aascaren Recentla. U.S. Commerce Dept. Censa Barcan, 1840-1930. Vuilleumier, Marion. Cape Col's Craigville. A History of Craigville Massachusetts. 1972.

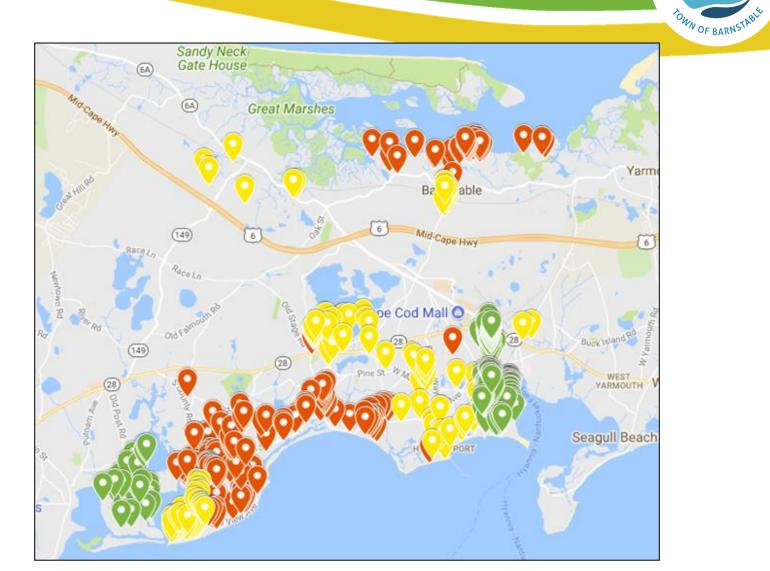






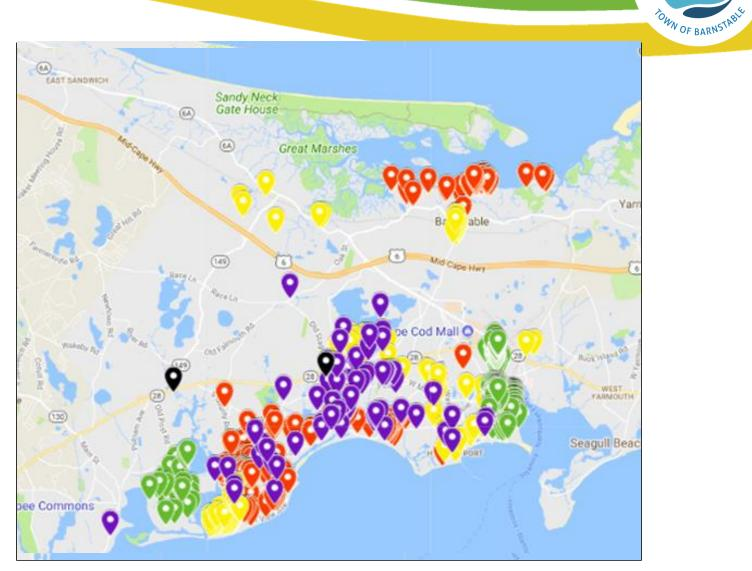
Local Historic Districts





DEVELOPMENT OF PARTMENT

Properties for Additional Survey



PEVELOPMENT OF PARTMENT

Properties for Additional Survey



Resources:

- The Massachusetts Cultural Resource Information System (MACRIS) – mhc-macris.net/index.htm
- The MACRIS Map maps.mhc-macris.net
- Barnstable Historic Preservation Plan www.townofbarnstable.us/ComprehensivePlanning
- Town of Barnstable Property Lookup www.townofbarnstable.us/Assessing
- Barnstable County Registry of Deeds www.barnstabledeeds.org



Historic Property Documentation Town of Barnstable

